Upper LA River & Tributaries Revitalization Plan Informational Meeting

Tuesday, April 9, 2019 6:00 PM – 8:00 PM Rose Goldwater Community Center 21710 Vanowen St, Canoga Park, CA 91303

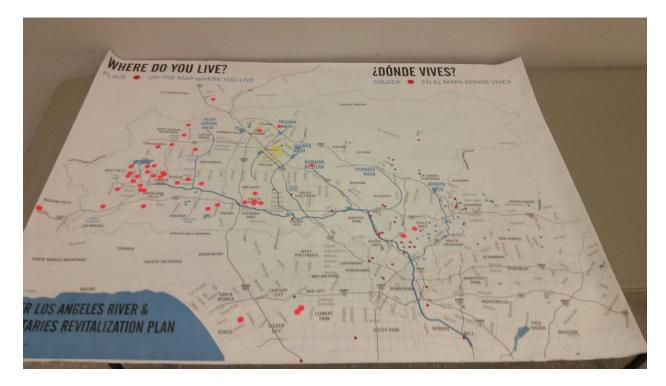
SUMMARY

Introduction

On April 9, 2019 The Valley Economic Alliance/Mulholland Institute hosted an informational community meeting to solicit input into the Upper LA River & Tributaries (ULART) Revitalization Plan. The role of the The Valley Economic Alliance/Mulholland Institute is to conduct community outreach for this planning effort. Prior to the meeting the The Valley Economic Alliance/Mulholland Institute used a variety of communication methods to promote the meeting. Approximately 45 community members attended the meeting.

Station 1: Tell us where you live

Community members placed dots on a map of the study area to show where they live.



Station 2: Tell us what you do at the River

Participants responded to a series of questions related to the tributaries and sections of the LA river that are being studied. The following is a synopsis of the responses.

Did you know there is a river?

Yes: 21 No: 1

Do you know what a tributary is?

Yes: 20 No: 2

What do you do when you visit the river?

Walk/Run: 12 Kayak: 2

Not yet, but will

Bike: 10

Not yet, but will

Go to a park: 6

Other: Comments provided below

- Ziplining
- Check the status of the homelessness issue
- I agree how are we serving those experiencing homelessness?

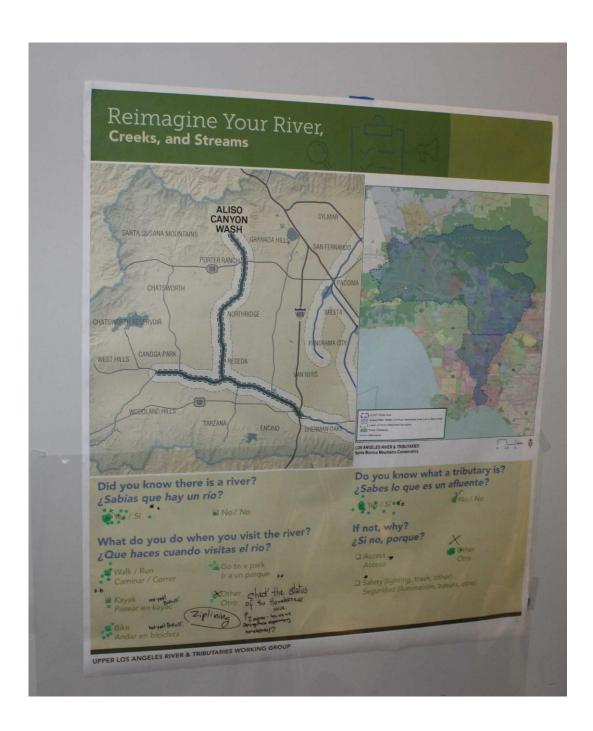
If not, why?

Access: 1

Safety (lighting, trash, other): 1

Other: 9

- Check the status of the homelessness issue
- I agree how are we serving those experiencing homelessness?



Station 3: Share your vision for the tributaries

Community members viewed visionary examples of opportunities for the tributaries. The following is a summary of the results across the 5 themes.

Aesthetics *Lighting*

Ex. 1 Ex. 2
Love it: 12 Love it: 5
Like it: 2 Like it: 1
Neutral: 0 Neutral: 1

Ex. 3 Love it: 9 Like it: 0 Neutral: 0

Defined Walkways

Ex. 1
Love it: 8
Like it: 0
Neutral: 2
Love it: 8
Like it: 3
Neutral: 0

Ex. 3 Love it: 13 Like it: 0 Neutral: 0

Additional Comments:

None

Landscaping

Ex. 1 Ex. 2
Love it: 10 Love it: 6
Like it: 2 Like it: 1
Neutral: 0 Neutral: 0

Ex. 3 Love it: 6 Like it: 1 Neutral: 1


Additional Comments:

Wayfinding

Ex. 1 Love it: 9 Like it: 0 Neutral: 0

Ex. 3 Love it: 8 Like it: 1 Neutral: 1 Ex. 2 Love it: 5 Like it: 2 Neutral: 0

Additional Comments:



Environment Resource Conservation

 Ex. 1
 Ex. 2

 Love it: 8
 Love it: 6

 Like it: 1
 Like it: 1

 Neutral: 1
 Neutral: 1

Ex. 3 Love it: 12

Like it: 0 Neutral: 0

Additional Comments:

None

Sustainability

Ex. 1 Ex. 2
Love it: 6 Love it: 9
Like it: 2 Like it: 0
Neutral: 0 Neutral: 0

Ex. 3 Love it: 7 Like it: 2 Neutral: 0

Additional Comments:


None

Habitat Restoration

Ex. 1 Ex. 2
Love it: 11 Love it: 6
Like it: 0 Like it: 0
Neutral: 0 Neutral: 0

Ex. 3 Love it: 8 Like it: 1 Neutral: 0

Additional Comments:



Safety Lighting

Ex. 1 Ex. 2
Love it: 13 Love it: 5
Like it: 0 Like it: 4
Neutral: 0 Neutral: 0

Ex. 3

Love it: 11 Like it: 0 Neutral: 0

Improved Access

Ex. 3

Love it: 12 Like it: 1 Neutral: 0

Additional Comments:

• Better surface for walking

• Better for cyclist

Multimodal Accessibility


Ex. 1 Ex. 2
Love it: 14 Love it: 11
Like it: 0 Like it: 4
Neutral: 1 Neutral: 0

Ex. 3 Love it: 4 Like it: 6 Neutral: 0

Additional Comments:

Walking

• Make the surface composite rubber



Access Community Amenities

Ex. 1 Ex. 2
Love it: 8 Love it: 11
Like it: 5 Like it: 1
Neutral: 0 Neutral: 0

Ex. 3 Love it: 8 Like it: 0 Neutral: 4

Open Spaces

Ex. 1 Ex. 2
Love it: 7 Love it: 5
Like it: 2 Like it: 2
Neutral: 0 Neutral: 0

Ex. 3 Love it: 8 Like it: 0 Neutral: 1

Additional Comments:

None

Recreation

Ex. 1 Ex. 2
Love it: 8 Love it: 5
Like it: 2 Like it: 0
Neutral: 3 Neutral: 5

Ex. 3 Love it: 5 Like it: 2 Neutral: 4


Additional Comments:

None

Defined Points of Access

Ex. 3 Love it: 6 Like it: 1 Neutral: 1

Additional Comments:



Infrastructure Sidewalks

Ex. 1 Ex. 2
Love it: 10 Like it: 1
Neutral: 1 Ex. 2
Love it: 10
Like it: 1
Neutral: 1

Ex. 3 Love it: 8 Like it: 0 Neutral: 0

Drainage

Ex. 1 Ex. 2
Love it: 8 Love it: 6
Like it: 0 Like it: 3
Neutral: 2 Neutral: 0

Ex. 3

Love it: 10 Like it: 1 Neutral: 0

Additional Comments:

None

Pedestrian Lighting

Ex. 1 Ex. 2
Love it: 6 Love it: 9
Like it: 0 Like it: 2
Neutral: 0 Neutral: 0

Ex. 3 Love it: 8 Like it: 2 Neutral: 0

Additional Comments:



Station 4: Storytelling

Community members were asked to share a memorable experience along/in the river. Below is a summary of key ideas taken from the videos that were recorded and stories that were written on the comment cards.

Video Summaries - April 9, 2019 - Upper Los Angeles River & Tributaries

Chris R.

Interested in recognizing Bell Creek as the origin of the Los Angeles River. It extends form "Topanga Canyon to the end of it." It is all single family residential along there and should not be opened up for biking and other access as this would give access to people's back yards, and be a disruption of those neighborhoods.

Discussion of "drainage ditches" and the ability of using Pierce College's farm area for mitigation of storm water runoff.

I am concerned over liability resulting from access, such as the dangers of drowning and other injury. Logically, might need lifeguards is access is given to the waterway. Access should not be given to the "whole" system.

Brittany B.

I am an educator and I believe communities should be given more access to education on the river.

Priscilla

I'm excited about what is coming. My story is about growing up in San Bernardino in the 1950s and 1960s. We would go up in the hills and have a picnic. We played in the San Gabriel River. You could even swim there. I would like to see more access for recreation. Kids now days just don't know about these things.

Bill R.

The L.A. River means a lot. In March of 1938 it rained for five days straight. The wave of water flooded and washed away everything in its path. After that, the Army Corps of Engineers built the flood control system so it would never happen again—all the way down to the harbor at Long Beach.

Liz C.

I live where the river begins. A lot of people don't know there is a river. That's why one of the streets is called Riverside Drive. It's great to throw things that float into the river—it's exciting. I would like to go out in a boat with my grandchildren. It's also nice to enjoy the flora and fauna along the river.

Kalyani V.

I am from India. There we would have school trips to the river to identify different species as part of nature. We would involve the school children.

Joe G.

I am from Reseda. I am interested in trails. I would like to see large continuous connecting trails as a resource for bike riding and such. There are currently many negative and disconnected sections. Better access along Aliso Creek. We have to keep in mind that the river and tributaries still have to control storm water, but make it friendly and utilize the space.

Rod S.

I live in West Hills. Participated in L.A. River Ride two years ago down by Griffith Park. I was unaware there were places you can stop. They have restaurants, rent a bike or get your bile fixed. I want to participate more. I would run, not more than 5K, and I might kayak. Events around the river would attract more people.

Randy W.

Our company produces videos for the San Fernando Valley. We now have a drone pilot. While practicing at Woodley Park we noticed the kayaks. We weren't aware of that and the potential that it offers. It was like being at a different time and place. But, there is an issue with the homeless around the river and its imperative that we deal with that issue in order to make the river a better place to play and work.

STATION FIVE – FRIENDS OF THE LOS ANGELES RIVER (FOLAR) THE RIVER ROVER

PUBLIC AWARENESS - BRINGING THE RIVER TO THE PEOPLE

Participants in the workshop wrapped up the evening with the opportunity to experience and explore the Los Angeles *River Rover*—FOLAR's 38' Mobile Visitor and Education Center that travels the streets and freeways of Los Angeles bringing the River to the people. It takes visitors on a tour of the River's past, present and future. Guests learn about the LA River watershed at the interactive watershed table, touch beaver and coyote pelts, listen to the song of the Least Bell's Vireo, and share their vision for the River as they would like to see it.

#


Reimagine Your River, Creeks, and Streams Draw a picture of things you would like to do at the River! iHaz un dibujo de las cosas que te gustaría hacer en el río! Share your vision I would like to have access to come close to flowing water, pondo, eraeld. I would like access pondo to be cludy marked + also accessable for hardicapped Places to sit. I would like educational displays to tale us the rues history a any other info.

Reimagine Your River, Creeks, and Streams



Draw a picture of things you would like to do at the River! ¡Haz un dibujo de las cosas que te gustaría hacer en el río! Share your vision Comparte tu vision

I imagine walking with my husband and son along the upper LA River exploring the brails, following the water flow, observing wildlife and enjoying the sunshine. This space would be such a wonderful addition to our community. I look forward to riding our blues and knyaking down the river!



Reimagine Your River, Creeks, and Streams



Draw a picture of things you would like to do at the River! ¡Haz un dibujo de las cosas que te gustaría hacer en el río! Share your vision Comparte tu vision

I would like sections of the siver to be a sate, fun + healthy place I could spend time with my family as I have two kids, 13+10. I envision good security so I have two kids, 13+10. I envision good security so I am feel safe, I see things like overnight load I am feel safe, I see things like overnight load Camp grounds with BBDs you am make smores at.

I see like paths and ducks and may be even a bird I see like paths and ducks and may be even a bird I see like paths and ducks and may be even a bird I see healthy envision a beautiful place that helps sanctuary. I envision a beautiful place that helps support a healthy environment. Aplace to make fun support a healthy environment. Aplace to make fun I memories, may be play frisher, ride scooters, just wilk the memories, may be play frisher, ride scooters, just wilk the park benches to sit at. I look favuard to this vision.

Reimagine Your River, Creeks, and Streams





Draw a picture of things you would like to do at the River! ¡Haz un dibujo de las cosas que te gustaría hacer en el río! Share your vision Comparte tu vision


I actually think that it would be very near to move a duck sanctrary to see & feed all the ducks bread, as ducks are very amussing to children.

Mate suff there are safety boundaries for children unless kayaking, etc. The river should have a beautiful - is picted up (clear) entrance is a beautiful inside too. There should be more than just greenery, I would love colorful gardens in spectacular, lighting - Lighting brings the crowd in especially photographers, as I know bour I am one.

It, the river place, will be very beautiful!







COMMENT CARDS

- Great E	oncepts for 1	the		
	- all move to			
	ote for the			
- The Person		4		
Dom cyops	monute lights	, landsonpy of po	ths	
persons unit	to on poten	trul honetoss	9	
nare additional comme		5-18	'	
PLEASE CONTINUE ADA		.!!	-	
			_	
			_	

·c				
St.				
				_
Reimagine You Creeks, and Streams	r River,			
ect a stamp when you visit ea ene un sello cuando visites cada a				
Barrell Barrell	9		The Book	
	Contract Con	100000000000000000000000000000000000000	tion (GATES)	













Turn in this sheet at the sign-in table before you leave and receive a prize Entregue esta hoja en la mesa de registro antes de irse y reciba un premio

Reimagine Your River, Creeks, and Streams



Collect a stamp when you visit each activity.

Obtiene un sello cuando visites cada actividad.



























Turn in this sheet at the sign-in table before you leave and receive a prize Entregue esta hoja en la mesa de registro antes de irse y reciba un premio

Reimagine Your River, Creeks, and Streams



Collect a stamp when you visit each activity.

Obtiene un sello cuando visites cada actividad.



























Turn in this sheet at the sign-in table before you leave and receive a prize Entregue esta hoja en la mesa de registro antes de irse y reciba un premio

Reimagine Your River, Creeks, and Streams

Collect a stamp when you visit each activity.

Obtiene un sello cuando visites cada actividad.























Turn in this sheet at the sign-in table before you leave and receive a prize Entregue esta hoja en la mesa de registro antes de irse y reciba un premio



Collect a stamp when you visit each activity. Obtiene un sello cuando visites cada actividad.











Reimagine Your River. Creeks, and Streams

Collect a stamp when you visit each activity.

Obtiene un sello cuando visites cada actividad.











Turn in this sheet at the sign-in table before you leave and receive a prize Entregue esta hoja en la mesa de registro antes de irse y reciba un premio

Reimagine Your River, Creeks, and Streams





Collect a stamp when you visit each activity.

Obtiene un sello cuando visites cada actividad.

















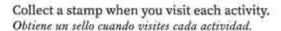






Turn in this sheet at the sign-in table before you leave and receive a prize Entregue esta hoja en la mesa de registro antes de irse y reciba un premio

Reimagine Your River, Creeks, and Streams

























Turn in this sheet at the sign-in table before you leave and receive a prize

Entregue esta hoja en la mesa de registro antes de irse y reciba un premio

Reimagine Your River, Creeks, and Streams



Collect a stamp when you visit each activity.

Obtiene un sello cuando visites cada actividad.





















